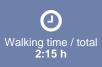
Wald - Luis-Trenker trail - Wald

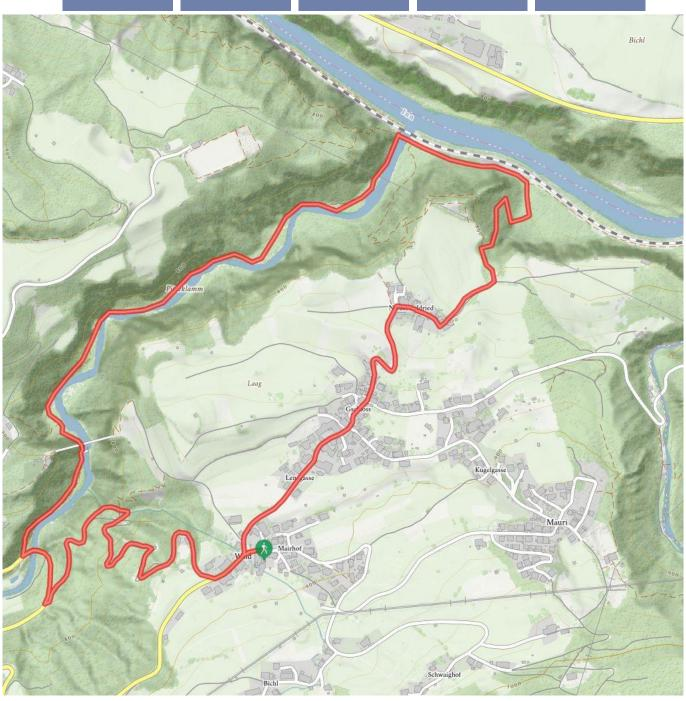




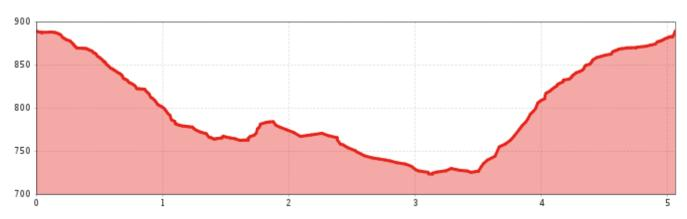








Wald - Luis-Trenker trail - Wald

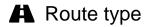


1 Information

Starting point Church in Wald

Destination point Church in Wald

Path surface forest path, track



Circular hike

S Family hike

Arrival

Take the bus till the bus stop Wald Feuerwehr.



Starting point: Church in the hamlet of Wald. At the school, turn right and walk along the old forest road to the river Pitze, then turn right again to walk along the Luis-Trenker trail. Just before reaching the river Inn, cross the river Pitze and follow the cycle path uphill. At the top, enjoy the spectacular views of the Hochimst hiking resort with the Muttekopf mountain, the Tschirgant peak as well as the Ötztal Alps. Follow along the railway tracks and then turn right into a steep gorge along a steep trail to the hamlet of Niederried. Walk along the road through the village to return to your starting point. (Luis Trenker Trail is closed in winter)

Impressions









