Circular route Leins - Wenns - Arzl-Ried

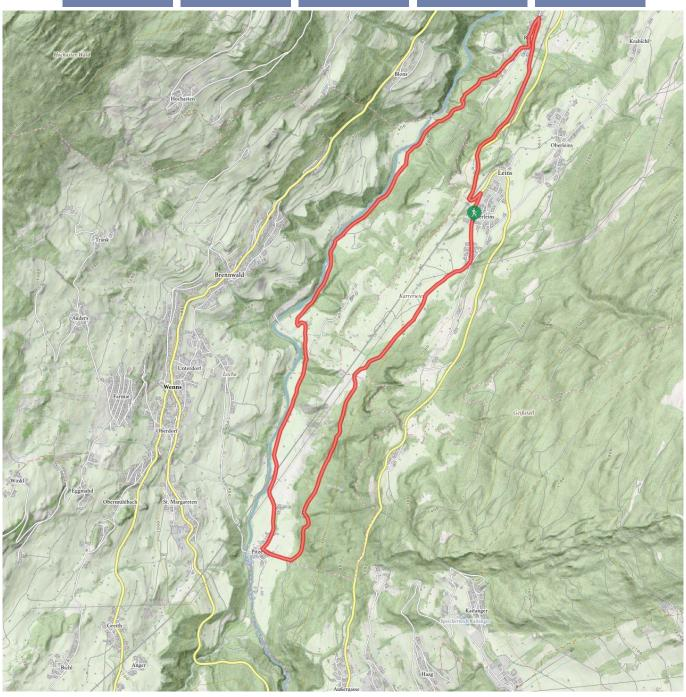












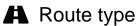
Circular route Leins - Wenns - Arzl-Ried

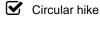


Information

Starting point Destination point Path surface

Church in Leins Church in Leins asphalt, forest path





Take the bus till the bus stop Leins Feuerwehr. For the arrival with the car use the car park Kirche Leins.



Starting point: Car park by the church Leins. At the church square turn right to the Karrertrog until you reach a chapel. Once there, turn right in the direction of the Karrer Wiesen and follow a forest path to the hamlet of Pitzenhöfe. From there, you may choose to continue walking to Wenns or return to Leins. To return to the start, take the path on the right after the Pitzenhöfe chapel in the direction of the Klärwerk [waterprocessing unit]. When you reach a crossroads, turn right and walk on a forest path along the river Pitze to the Blonerstein and Arzl-Ried. Once there, a forest path takes you back to the starting point.

Impressions









