Zaunhof/Grüble – Ludwigsburger Hütte – St Leonharder Höhenweg (high-



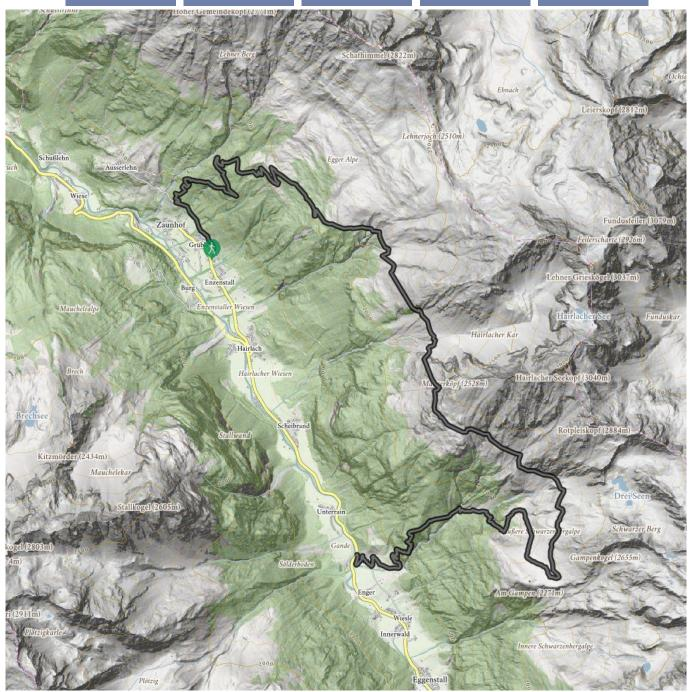
Elevation gain 1180 m



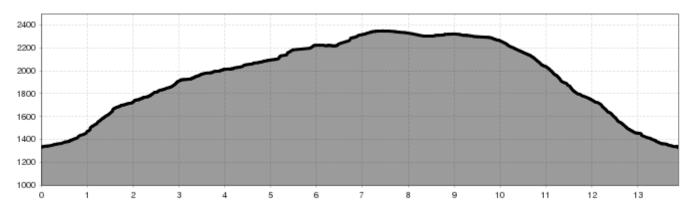








## Zaunhof/Grüble – Ludwigsburger Hütte – St Leonharder Höhenweg (high-level trail) – Bich





Starting point car park, goods cable car near Zaunhof/Grüble

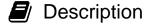
Finishing point

bus stop Zaunhof Grüble

Path surface track, high-level-trail

Getting there

Take the bus till the bus stop Zaunhof Grüble.



From the starting point, climb up to the catered mountain hut Ludwigsburger Hütte. Then continue to walk in the direction of the Lehnerjoch. After approx. 10 minutes tak e a right and follow the waymarked trail leading south. After crossing a few cirques and brooks, there is a secured track to the Hairlacher Kar. Following this, there is another ascent to the Scharte am Westgrat of the Hairlacher Seekopfs summit. Continue after this to the Maurerköpfl peak. Keep on southwards to the crossroads 'Am Gampen', then downhill to the derelict mountain hut Äußere Schwarzenbergalm and then continue on to Enger/Bichl.

Please note that this trail is only suitable for experienced hikers with good stamina.

## Impressions









