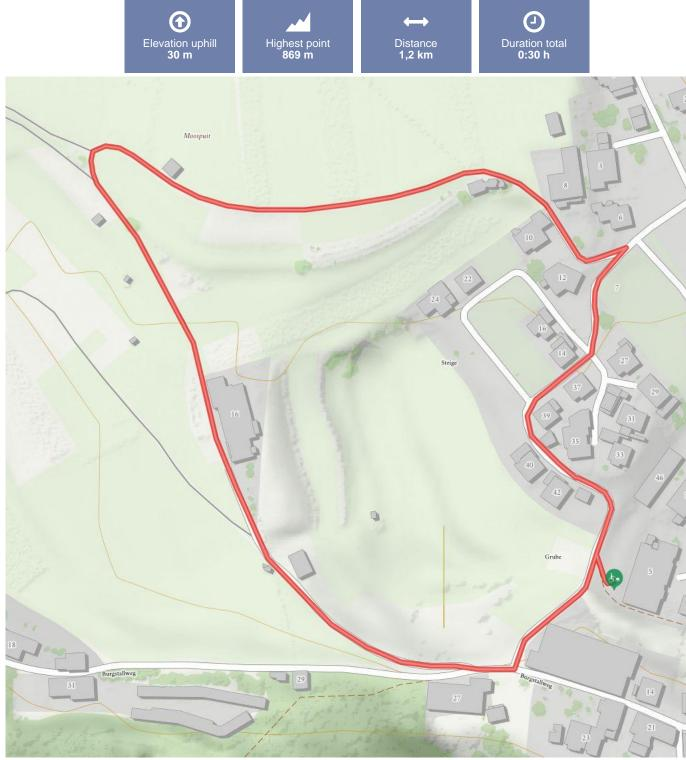
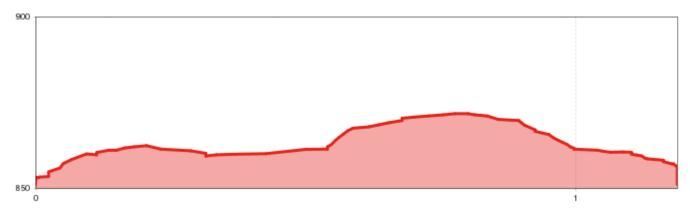
Around the Breite with Swiss-Trac or electric bike



Around the Breite with Swiss-Trac or electric bike



Information

Elevation downhill 30

Starting point Arzl, Car park Steige

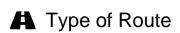
Destination point Arzl, Car park Steige

Path surface Asphalted road, forest road with high turf

Parking By the car park Steige.

Arrival, public transport Take the bus till the bus stop Arzl Gemeindeamt.

Suitable for wheelchairs Wheelchair accessible



Swiss Trac Tour

E-Speedbike Tour

L Contact

Name	Ortsinformation Arzl
Street / number	Dorfstraße 36
Zip code	6471
Town	Arzl im Pitztal
Phone	+43 (0) 5414 86 999
E-Mail	info@pitztal.com



Swiss Trac or Speed bike tour: The route starts from the car park at the fire station with a short, steep ca. 100 m climb on a tarmac road. This is easy to manage by Swiss-Trac. The route carries on with continuous upand downhill sections. After approx. 0.5 km continue on the forest path with a high central grass verge. The circular route returns in the direction of the houses and the car park along the main village road, which has little traffic.



Impressions







