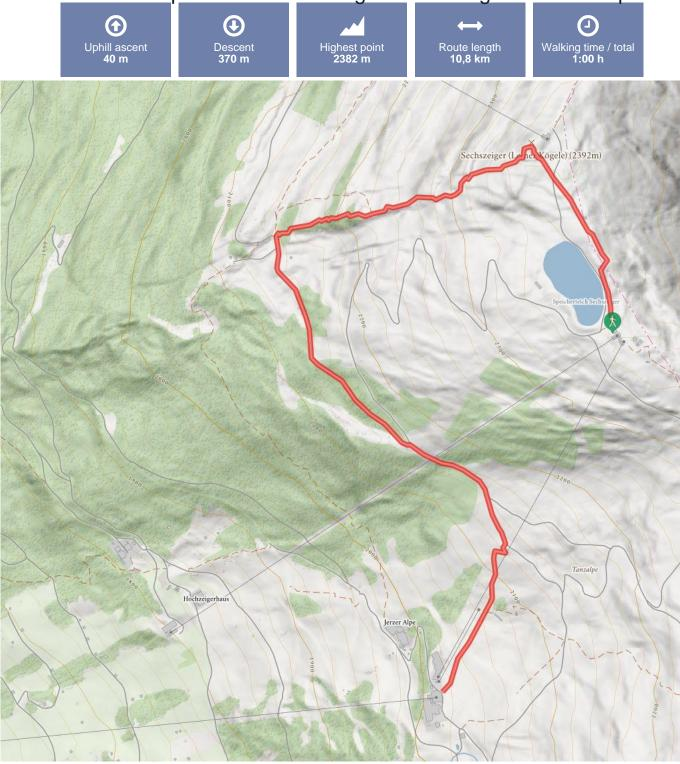
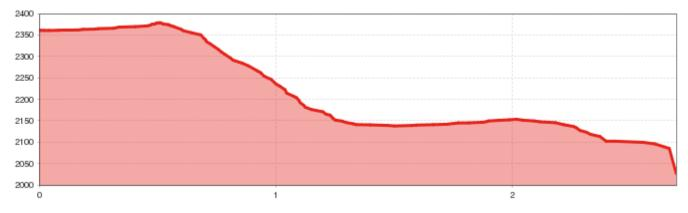
## Double chairlift top station - Sechszeiger - Hochzeiger Gondola top station



### Double chairlift top station - Sechszeiger - Hochzeiger Gondola top station

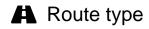


#### 6 Information

Starting point Double chairlift top station

Destination point Hochzeiger Gondola top station forest path, track

Path surface



Circular hike



#### Arrival

Take the bus till the bus stop Jerzens Hochzeiger. Afterwards use the lift (Sektion I+II) up to the starting point.

## Description

Starting point: double chairlift top station. Passing the beautiful lake (1.8 ha water surface) a path to the left leads up to the 2,395 m Sechszeiger pea k with magnificent panoramic views. The walking time is approx. 10 minutes. Descend to the left towards the catered mountain hut Kalbenalm and from there continue either to the catered mountain hut Tanzalm or the top station of the gondola. Alternative route: you can also return to the intermediate station by double chair lift.

# Impressions



