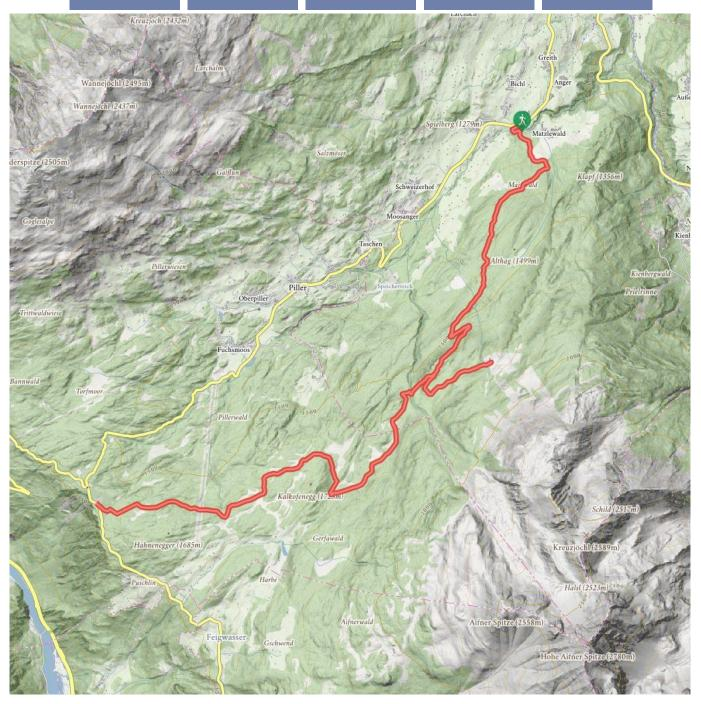
Matzlewald Säge [sawmill] – Kielebergalm – Naturparkhaus [Nature Park Centre] at Gachenblick → □

Uphill ascent **730 m** 

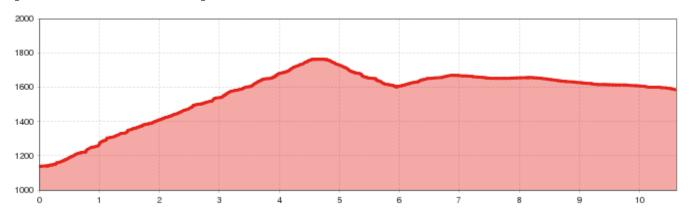
Descent 270 m Highest point 1767 m

Route length 10,6 km

Walking time / total 3:30 h



## Matzlewald Säge [sawmill] – Kielebergalm – Naturparkhaus [Nature Park Centre] at Gachenblick





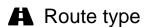
Starting point

District of Matzlewald, sawmill

Destination point

District of Matzlewald, sawmill

Path surface forest path, track



Circular hike

Arrival

Take the bus till the bus stop Wenns Matzlewald.



From the starting point, walk along a forest path, always bearing right to the catered mountain hut Kieleberalm (1,761 m). After taking a leisurely break there and enjoying the panoramic view of the lower Pitztal valley, retrace your steps for a short while following signposts to the Naturparkhaus [Nature Park Centre]. After the first bend, turn off left by a forest track, that takes you almost directly to the Nature Park Centre (1.560 m).

A public bus will take you back to the bus stop Matzlewald. From there it is only a short walk along the road to return to the car park by the sawmill.

## Impressions









