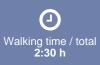
Fire station - Ritzenried

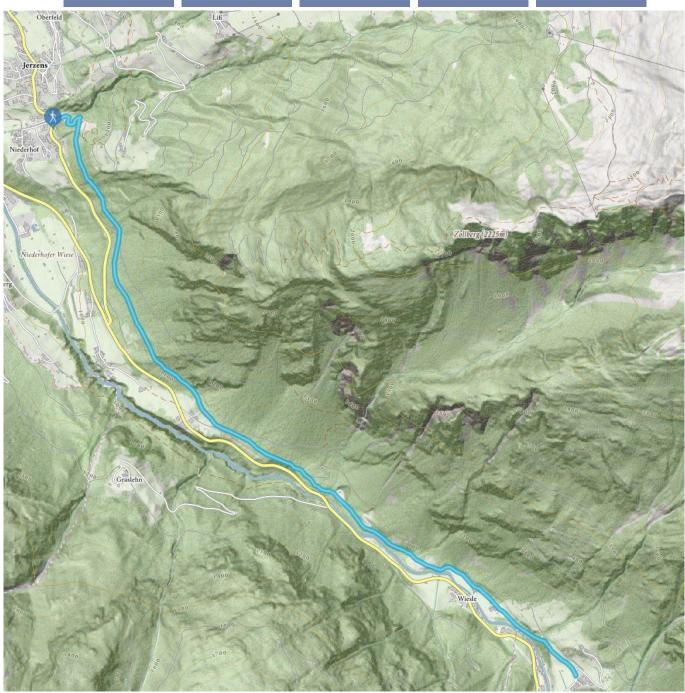




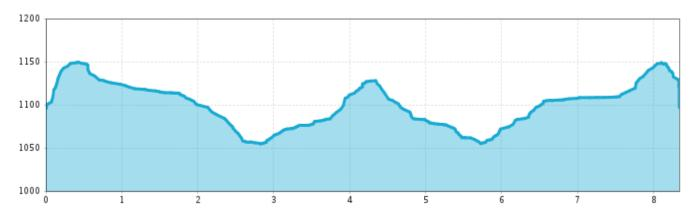








## Fire station - Ritzenried





## Information

Starting point

**Bus stop Jerzens fire station** 

Destination point

**Bus stop Jerzens fire station** 

Path surface

winter hiking path

Arrival

Take the bus till the bus stop Jerzens fire station. For the arrival by car you can use the car park church free of charge (ca. 2 min - 100 m distance from starting point).



## Description

Starting point is on the opposite side of the re station, on the right hand side of the Mühlbach stream. There is an easy ascent at the start of the walk, otherwise there are only minor gradients. At the rst fork, follow the path on the right to the hamlet of Schön and then continue to Ritzenried. Follow the same way back to the starting point or take the Regiobus Pitztal. There are several options for a pub stop only a few minutes' walk from the starting or end point of this walk (Pitzloch, Restaurant Zirm and Hotel zum Lammwirt).

## Impressions

